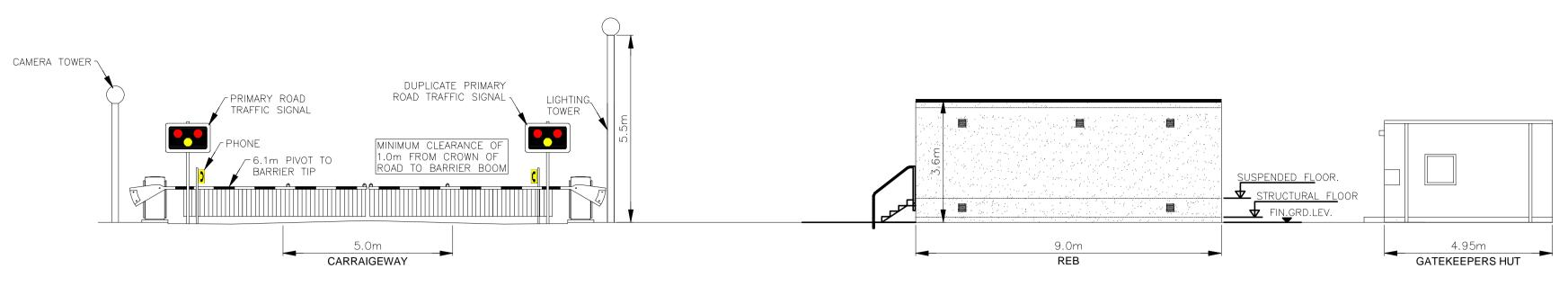
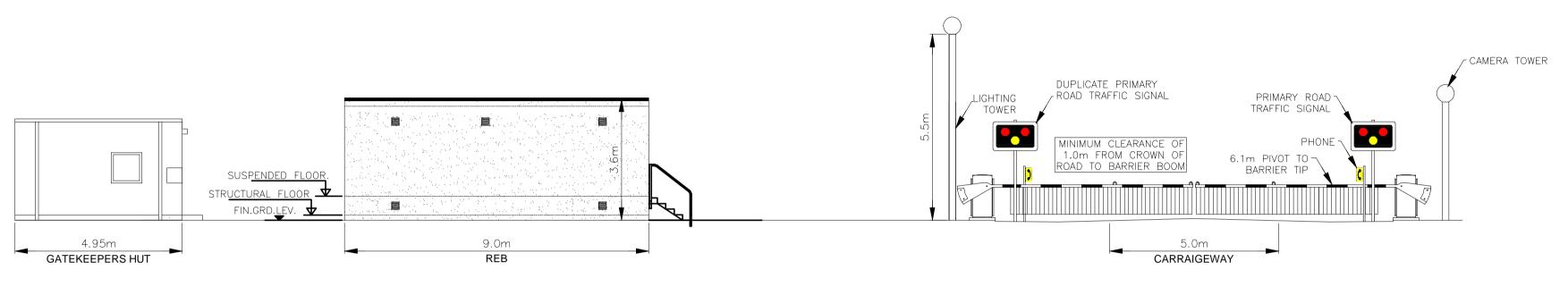
NTS FIGURE 9 XC209 BALLYHAY

NOTES:

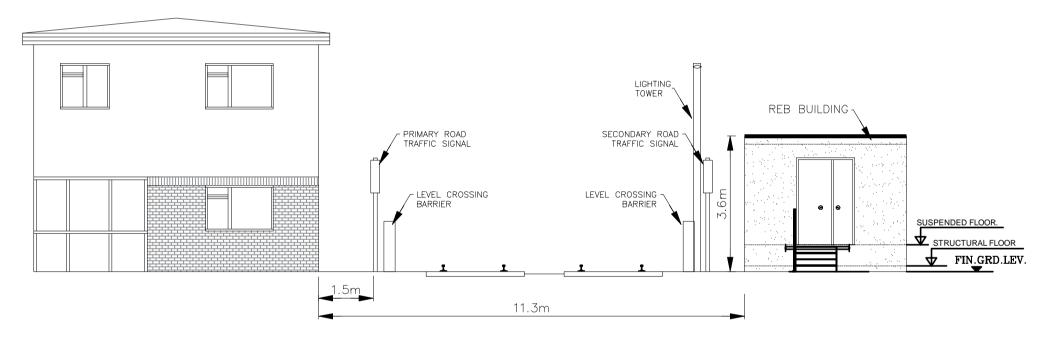
ALL DIMENSIONS ARE IN METRES UNLESS OTHERWISE STATED



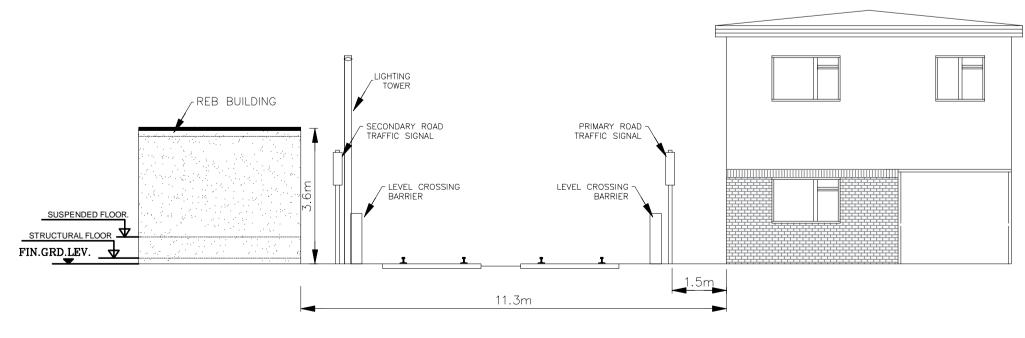
ELEVATION AS TRAVELLING EAST TO WEST



ELEVATION AS TRAVELLING WEST TO EAST



CROSS SECTION LOOKING NORTH



CROSS SECTION LOOKING SOUTH

© Ordnance Survey Ireland. All rights reserved. Licence number EN 0039719



Rev	Ву	Date	Description	
0	AB	APR '21	FINAL	
				$\overline{}$

Project:	CORK LINE LEVEL CROSSINGS							
Component:	EIA	DAWING						
Title:	PROPOSED ELEVATION - XC209 BALLYHAY							
esigned:	File Name:			Drawing No.				
rawn:	Original scales:	1:100 @ A1		32111000-JAC-SDN-XC209-DR-S-0002				
hecked:	Date:	APR '21						